

# ENNOVATE

# **Environmental Offsets**

Linking into local biodiversity initiatives





### Environmental Offsets:

- What makes a good offset?
- What makes a <u>really</u> good offset?

Hume Highway duplication project failed to protect threatened species, ANU study finds

ADC Riverine. Ity benamin Shuttyte lipitated Sat at 8 Mare



The study found no evidence that the boxes had been used by the superb parrot and on only seven occasions where utilised by the other target animals, across 3,000 checks.

About 8 per cent of boxes had fallen from their tree.

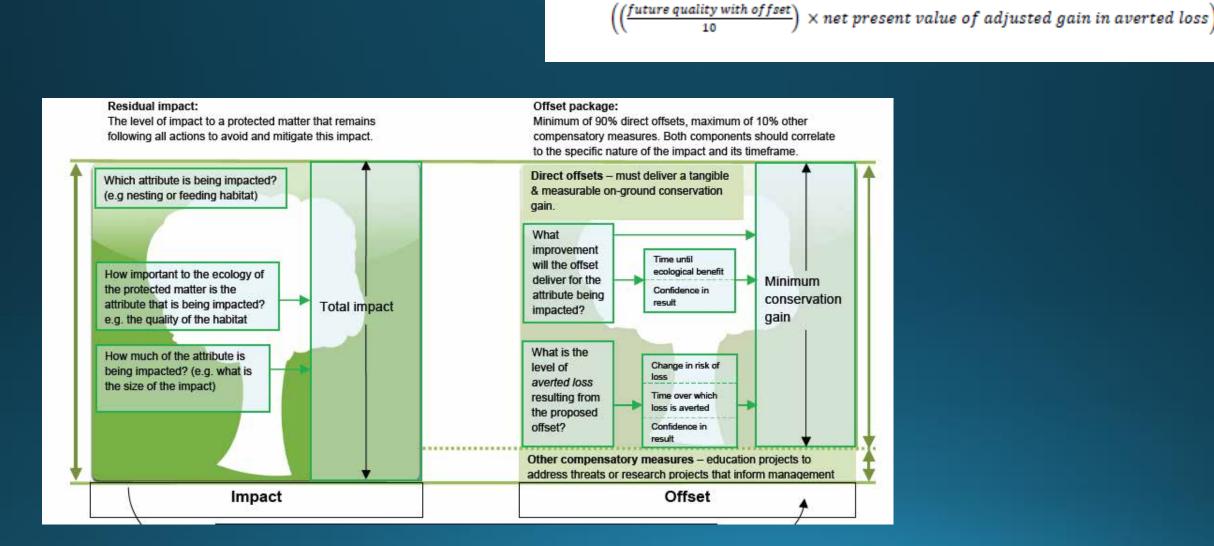
#### Critically endangered western ringtail possums could be wiped out in 20 years

By Gian De Poloni Upstated 1 May 2017, 1 18pm



However, motion-activated censor cameras on the bridge only recorded two crossings in 270 nights.

## In 2012, Canberra released its EPBC Act Environmental Offsets Policy... ((net present value of adjusted gain in quality) × future area without offset) +




								Offset calcula	tor								-
	Protected matter attributes	Attrib ute releva nt to case?	Total quantum of impact	Units	Proposed offset	Time horizon (years)	Start area and quality	Future area and quality without offset	Future area and quality with offset	Ra <del>v</del> gain	Confiden ce in result (%)	ed	Net present value (adjusted hectares)	% of impact offset	Minimum (90%) direct offset requirem	Cost ( <b>\$</b> total)	Information source
	1	Ecological Communities															
	Area of community	No				Risk- related time koricos (msr. 20 years) Time estil ecological besefit	Start area (becture *) Start quality (scale of	Risk of loss (2) without offset reture retaine without offset offset offset	Filsk of loss (2) with Affact area with offact (adjusted kectures) rware quality with offact								
		3 7			2 2		0-10)	- Combrat .	famle at			9	1		-	87 - A	
					_			Threatened spe	Rish of					_			
ator	Area of kabitat	No				Time over which loss is sweeted (max, 20 years)	Sturt ures (hecture s)	loss (2) without Patere area without offset (udjusted	loss (2) with Affact. Future area with offset 0.0 (adjusted bectares)								
Offset calculator						Time estil ecological beaefit	Start quality (scale of 0-10)	Future quality without offset	Future quality with offset								
OID	Protected matter attributes	Attrib ute releva nt to case?	Total quantum of impact	Units	Proposed offset	Time horizon (years)	Start value	Future value without offset	Future value with offset	Raw gain	Confiden ce in result (%)	ed	Net present value	% of impact offset	Minimum (90%) direct offset requirem	Cost (‡ total)	Information source
	Number of features e.g. Nest kollows, kobitat frees	No															
	Condition of habitat Change in habitat condition, but no change in extent	No															
		-						_									
	Contractor of States	K															

The EPBC Offsets Policy relies very heavily on the concept and quantification of "Habitat Quality"

...across both impact and offset sites

ln 2013 **Talison Lithium** submitted a referral for the clearing of 75 ha of **Black Cockatoo habitat** near Greenbushes, to allow for the continuation of its mining operations...

...and the search for offsets began






### BC Habitat Quality Rapid Assessment Tool:

- Developed using scientifically-relevant habitat attributes;
- Semi-quantitative;
- Used to screen offset options as a prelude to expert study.

Attribute	Description	Value					
Diversity and abundance of foraging species (including non-native)	Areas with high abundance of marri, many heavy with fruit. Occasional jarrah, she-oak, banksia, hakea. Multiple remnants dominated by non-forage species such as flooded gum and acacia. Some areas poor condition	NIL	LO	AV	HI		
Evidence of foraging	Multiple evidence (feeding residues from marri nuts at various states of decay).	NIL	LO	AV	HI		
Suitable roosting sites	Remnants included significant marri trees considered suitable for roosting. Historical logging has removed most large trees.	NIL	LO	AV	HI		
Evidence of roosting	None observed	NIL	LO	AV	HI		
Suitable nesting sites	Remnants included significant marri trees considered suitable for nesting. No hollows observed. Historical logging has removed most large trees.	NIL	LO	AV	HI		
Evidence of nesting	No evidence of nesting observed	NIL	LO	AV	HI		
Proximity to water	Open water (mine drains, dams and lakes) present in surrounding area (1-3 km). No open water in expansion area.	NIL	LO	AV	HI		
Condition & resilience	Condition varies; evidence of feral pigs; good representation of younger age-class marri (mostly seeded by the mining company in the 1990's) but relatively few older trees due to logging; isolated nature of stands offers some protection from fire.	NIL	LO	AV	н		
Presence of competitors	No competing bird species (eg galahs) observed (general low abundance of birds). Potential for bees to be present but no hives observed (probably too cold to see activity)	NIL	LO	AV	HI		



# What makes a good offset?



# What else?

)1	02
<u>real</u>	Good
hreat	chance
xists.	success

t

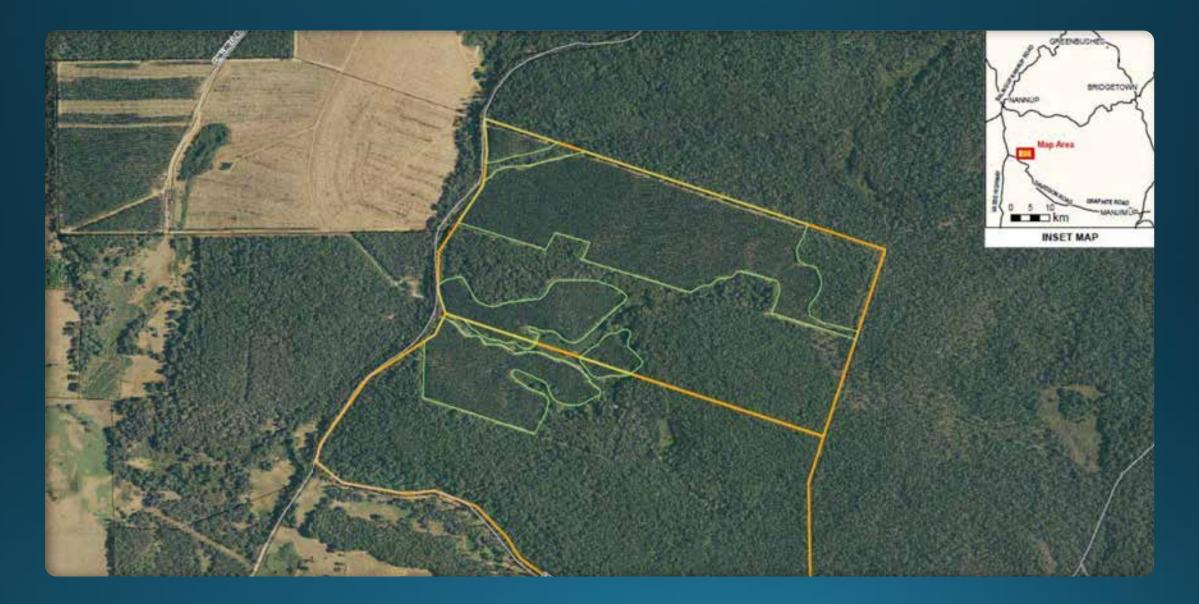
e

#### 03 Equipped for the longterm.

of

04

Measurable progress. Offset options that we looked at



Conserve & Enhance – 200 ha adjacent to State Forest



Replant and protect – 45 ha farmland adjacent to State Forest




Enhance and protect – 105 ha farmland with DRF & wetland areas

# Enter the Blackwood Basin Group







Waterbird Open Day & Boardwalk Launch

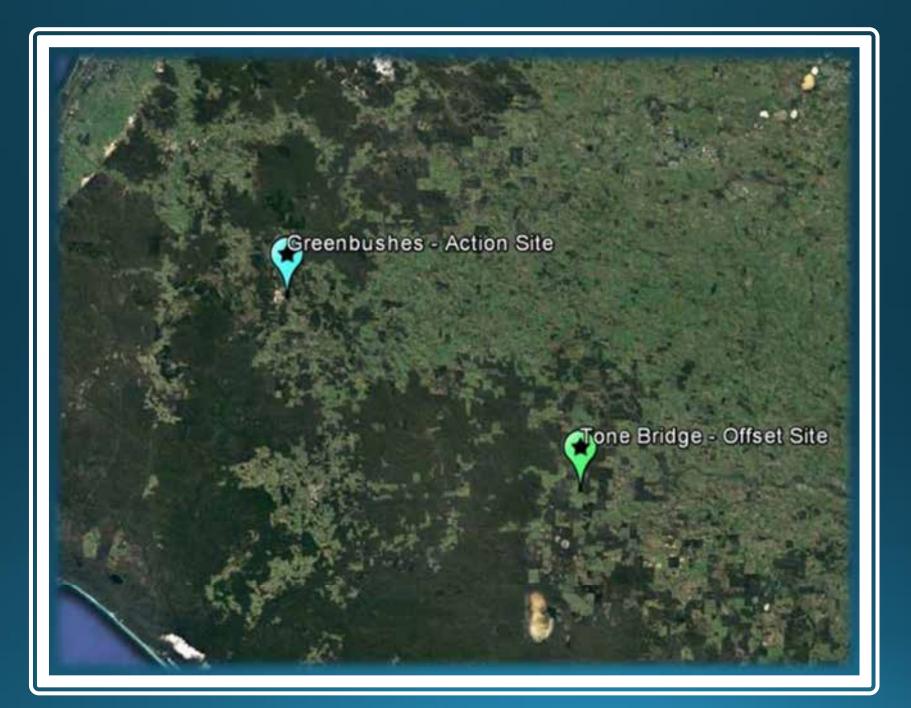
Saturday, 10th June 9am—1pm

Schwenke's Dam, Greenbushes



You are invited to join the Blackwood Basin Group for an informative and fun packed wrap-up of the BBG's flagship WaterBird Project and the official launch of the new nature viewing boardwalk.





BBG issue: large areas of Jarrah-Marri open woodland – under pressure from increasing cattle grazing...







# Offset site

- 123 ha of jarrah/marri of mixed age class
- Two large unfenced remnants on farmland used for cattle grazing
- Known utilisation by BC
- Contiguous with larger remnant.





## Mechanism

- Landowner, with assistance from BBG, constructs fence to specified standard, removes stock and enters into a 20-year maintenance agreement.
- 2. Offset program will be managed 'on the ground' by <u>BBG</u>, with annual inspections & reports provided to Talison.
- 3. Program entirely funded by <u>Talison</u> <u>Lithium</u>, with appropriate governance measures including legal agreements, external audits and regular meetings.



## Offset assessment

01 A real threat exists. Cattle causing physical damage to trees and soil No recruitment Good research

02 Good chance of success. Simple and proven method (fencing + planting) 15-yr old recoveries next door Good research

#### 03

Equipped for the long-term. Perpetual covenant Farmer retains land BBG has 25 yrs plus of experience Talison retains

04

Measurable progress. Real indicators Annual audits and condition reports Baseline and periodic BC utilisation surveys

#### Equates to 107.7% of proposed impact.

obligations

-		Attrib	_	_				Officet calcula	tor		_			_	Minimum		-
	Protected matter attributes	ute releva nt to case?	Total quantum of impact	Units	Proposed offset	Time horizon (years)	Start area and quality	Future area and quality without offset	Future area and quality with offset	Raw gain	Confiden ce in result (%)	ed	Net present value (adjusted hectares)	% of impact offset	(90%) direct offset requirem	Cost ( <b>\$</b> total)	Information source
	Ecological Communities																
	Ares of community	No				Plisk- related time korizon (max. 20 years)	Sturt ares (bectare 3)	Risk of less (2) without Future wrss without fadigeted	Flink of less (%) with Allow Future area with offset [adjusted kectures]								
						Time ustil ecological benefit	Start quality (scale of 0-10)	ruture quality without offset	quality with offset								
1				_				Threatened spe	cies habitat								
	Area of babitat	No				Time over which loss is arented (max. 20 years)	Start arts (bectare 2)	Risk of loss (2) without offset ares without offset (adjusted	Risk of Inss (2) with Affast. Future area with offeet (adjusted bectares)								
						Time satil ecological beacfit	Start quality (scale of 0-10)	Feture quality withost offset	Future quality with offset								
	Protected matter attributes	Attrib ute releva nt to case?	Total quantum of impact	Units	Proposed offset	Time horizon (years)	Start value	Future value without offset	Future value with offset	Raw gain	Confiden ce in result (%)	ed	Net present value	% of impact offset	Minimum (90%) direct offset requirem	Cost ( <b>\$</b> total)	Information source
	Number of festures e.g. Next Kollows, labitut Dees	No															
0	Condition of habitat Change in habitat condition, but no change in estant	Na															

### Outcomes

- ③ Measurable benefit for the environment active measures applied to susceptible areas.
- Senefits to the company: lower capital outlay; reduced business risk; less demand on staff resources.
- © Benefits to local NRM: capacity building, stable funding source, and a transferable framework for similar projects.
- © Benefits to the landowner: 'cost neutral' landscape and ecosystem protection & enhancement, ownership retained.





# Work together to maximize the benefits of your offsets



### With special thanks to: Talison Lithium Limited And Blackwood Basin Group



Further details available – search for *EPBC Assessment 2013/6904* Offset Management Plan available at *www.talisonlithium.com*