



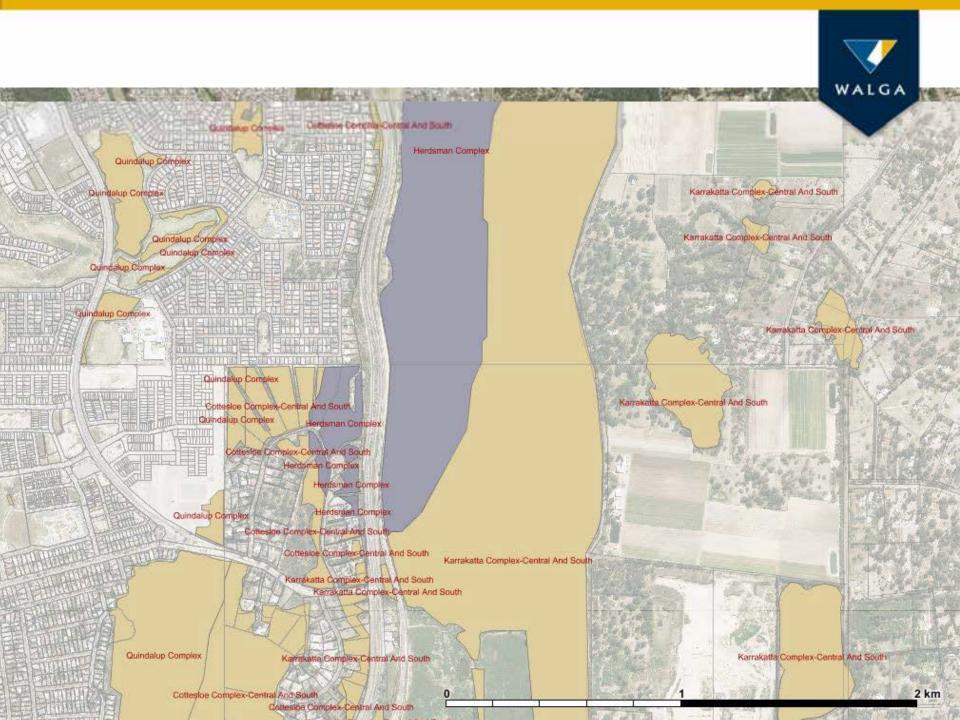
ENVIRONMENTAL PLANNING TOOL

An easy to use platform for accessing, creating and sharing mapping data to inform land use planning and natural area management

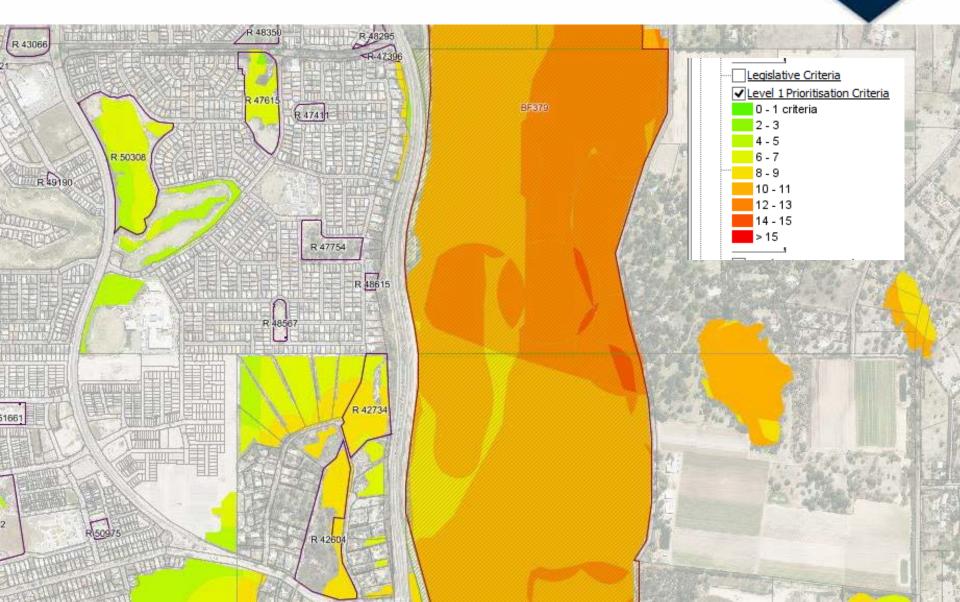
Renata Zelinova Business Development Officer (Environmental Planning Tool) 26 May 2017













Overview

Introducing the Environmental Planning Tool

What information is available?

What can it be used for?

 How its use improves environmental practice in Local Government?



Key features

- Over 300 data
 layers with an interpretation guide
- Unique reporting functions
- No specialist software required



 Functions to allow simple calculations, measuring, mapping and communication with stakeholders



Available data

- Location/Topographical features
- Environmental Considerations
- Natural Areas with Some Levels of Protection
- Priorities for Further Investigations
- Additional Considerations
- Land Use
- Local Government Specific Information
- Administrative boundaries
- Climate
- Census 2011



Interpreted data



| Currency | Line to Mediately |

T Cata Controllari

Environment Plannir	Selected Features	-		X	
File Edit Themes Loc	Copy to Clipboard				
m a a a					7 62

T Description

the restrict community ruspling of remnant registron (Laive 3 Promission Systems

(i) lbp.asn.au/en.htm#b6ala3

We want the large place remove that the advances are in the Region Planesce is included another the source of the properties and the Region Planesce is included another that present the source that is a complete to return and in complete to return and in the region Planesce is included another that present the source that is a complete to return and in the research and in the region Planesce is included another that present the source that is a complete to return and in the research and in the researc

The spalls mode for Level 1 Profits after eas fully storp organisations and specifically maked statems. Take a loss for statems used to build be mode incoming trief descriptions, data contribers and currency.

Those & List of breatest Lawy In level 1 promoted on

Forest Managemen

TRAY TO CHIMME | CONTINUE

And in France	years.	Page Story	THE PROPERTY.	200,000	Pour Acquirement
	SPW/ Haraged Lands and Haters	Dead to ligatify interest parks, induse reserves.	Deprinat of Panil are Wilding	20	Secretarion in
N	A 100	order stor gard. Sector 1 in ignirearies.			
	Report Paris	route al Rejora Parus	Department of Paris, and vincing	20	See Separate Appendix 5
	Sattone	Pouse of Sun Foreign Dear in the Pert Genous of Major	Seattern/Paring	20	Service of the last of the las
	Contractor	Crosm reserves, rectact for conservation	Lindgille		95.0
	South Brigger - Peer Sector Regionary Digitalisms. Natural Annies	Fee Regurally Systillant Natural Areas	Office of Streaments Probable Adherin	20	See militario m National
	Firest Management Ray 2014-2003	List to list thy area software Sana matrix Zone and Informa Reserves	Septime of the control of	20	_
	NAME AND POST OF STREET	Settlet ustatis, suspicial zince the mentilized agreement	Department of Ferry and Williams	205	SHERWING P
	DPM (Merallo chere)	Destrict projection with Content and the	Department of Parks of Street Street	20	SHIPPOPPER P
	DIATES PRODUCTIONS	dettes velaris liser n AD lettry of injurier service in Autrala Ausig 2011	Aug	202	
NIPRING NO.	2013 remnant vegetatur entent by vegetatur sompress	Mod up-to-date remnal vegetation extent by vegetation complemes, excluding plantations.	Loui Societty Poyan	20	
	BAA71 Suivepres	menn Brigary april Negorial attir for Authoria (BNA) VS Tregoris represents a sind-upor lawer approach to country of the land surface.	Department of Essenating Encourages, roller, Especially and Communities	200	Sectional Control of C
	WKIRT (544	Usual Superment invalues with the NYSCP study and tourists, users consider the time and of recovery regulation returns.	Leight	20	
10,1493,5	Threshold and Priority Flora	Cortain record of the served and prior to by a Calend	Separties of Park and Widow	2014	SHIP COUNTY
90,74 F0,E	Thressed art Profit Fauta	Cyter Note of the News and purple to the News	Department of Family and Widole	20	141 141 141 141 141 141 141 141 141 141
P1,14 P1,6	Trivelened and Prorty Communities	Cortains records of threatened and priority ecological communities believed	Suprier Plant and Width	201	Services II
10_9	Carvey's transconder rated.	Includes that data separat including draws industry investigation as Cannady's feeding hasted on the South Copyal Plant and in the James Parent, known reporting after and known treeting sites.	Squetner of Fernancy/halfe	21	De resident Austrial
	Vasters Swamp Torking Solice Habitat Force . Aces	Freedom Sharing Turbose College Haling Ages as described in Streebie 2 of the Bovo omnerical Anderson Charles Sharing Turbose Haling Ages on Charles Will	Mar / Bull among Rabello Admin	Bd	052
POJ0	Syntactics	Contains records of four considered by Milant for the Perth and Pee. The added new completed by the Technique Franciscop Consult.	use Sudienty Project	2e	Augost on LBP
	Yar Nootens	Serble surface of San Page (San projective)	Squirer Plant an Wilson	121	Secretary Secretary
N(Y	Cache strateges	Contain accord of this spaces decring it are Part and Pass. The passes are completely the Northco Horolog Grap	CONTROL WAY WAY OF	200	CHRIST
64,7	Correctivity	A detailed contains variation valued on the Rept of Section (August and August according images in the Rept and Real regions, based on the Rept Regions according images and the South Vees Regions according to the Rept Regions according to the Regions according to th	Local Scot-wish Program	20	
PET	Secretary veteral Supriscosts Flan	Insulan deliberar of Cohenidar Selegan and Resource Streament values.	Department of Facus and Artistan	20	245.1164.000.11



What can the EPT be used for?

- Running site/area specific reports
- Assessing potential impacts of prescribed premises on 'Specific Ecosystems'
- Accessing information on vegetation retention/protection status
- Informing land use planning at all levels
- Informing local natural area prioritisation/conservation planning





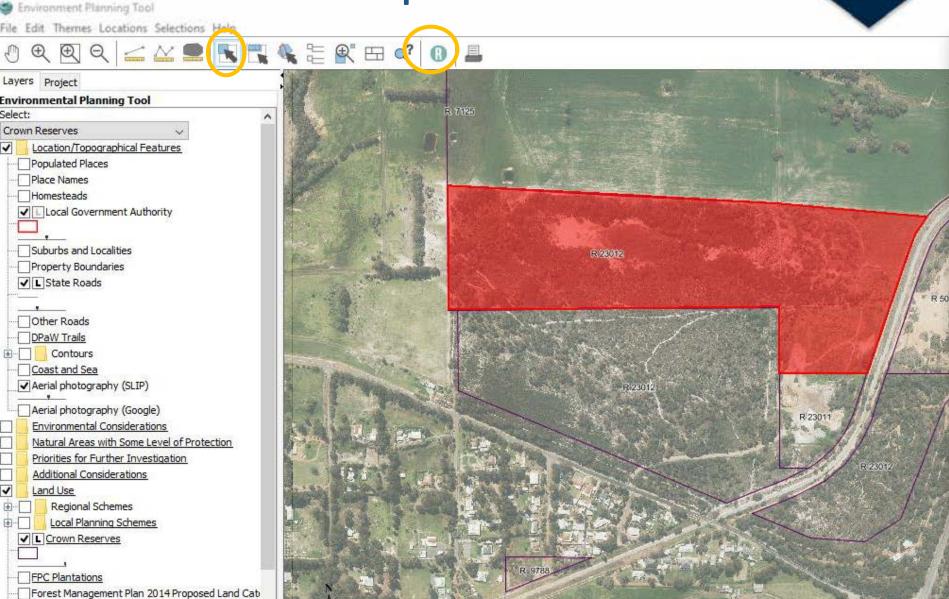
...and there is more

- Planning and monitoring natural area management
- Designing and planning for restoration of ecological linkages
- Preparing grant applications/tender specifications
- Creating maps for reports including local planning strategies, environmental strategies, greening plans or management plans
- Enabling clear communication between stakeholders

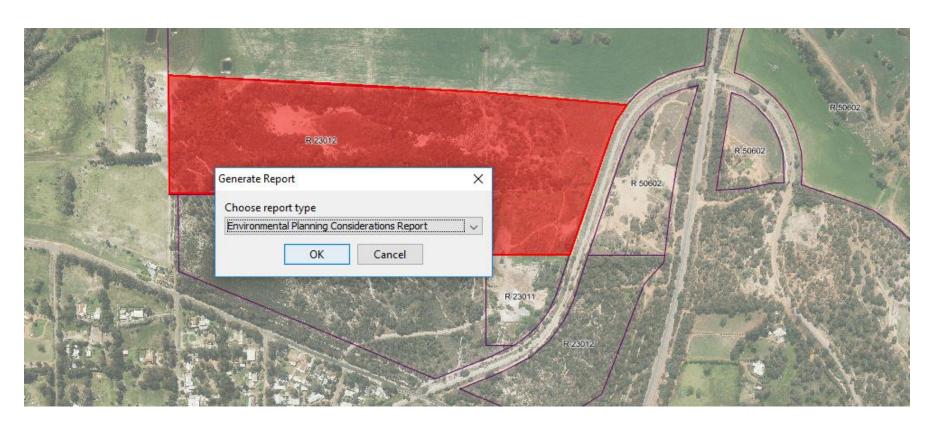


Desktop Assessment









Environmental Planning Consideration Report



Use the EPT to inform the implementation of Strategic Purpose Permits for native vegetation clearing?



Assess whether the proposed clearing can be implemented under the SPP provisions

Generate a desktop assessment report to inform the DER required 'Native Vegetation Clearing Report'

Create clearing footprint shape files for DER reporting

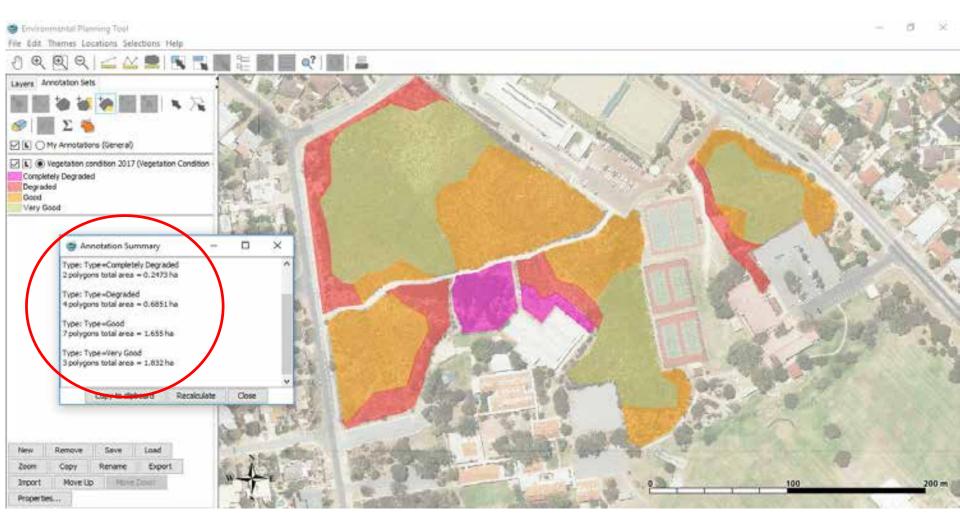




Desktop Assessment Report for Native Vegetation Clearing Application

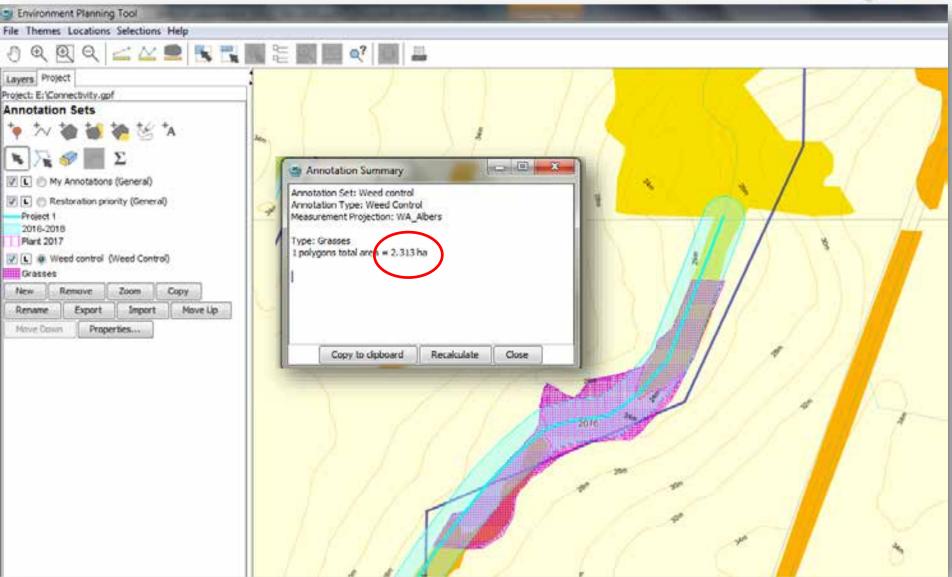


Mapping management issues



Preparing grant applications

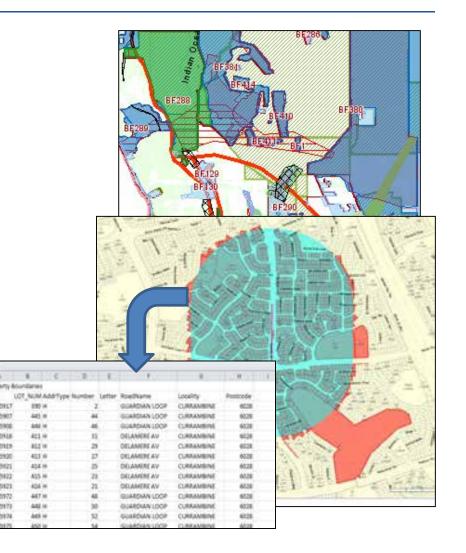






Communicating with others

- Exchanging project files
- Generating shape files compatible with common GIS applications
- Importing shape files from stakeholders
- Generating lists of properties for targeted communication





How the EPT improves environmental practice in Local Government?

- Raises awareness of environmental data
- Facilitates consistency in meeting regulatory requirements and increases workflow efficiencies
- Allows consideration of local values in the regional context
- Increases Local Government capacity to undertake strategic planning or reserve management and consider environmental issues in decision making
- Facilitates cross boundary cooperation and stakeholder communication





Photo: Google images



More information

WALGA's website:

http://lbp.walga.asn.au/Tools/EnvironmentalPlanningTool.aspx

Contact:

Renata Zelinova on 9213 2521 or (Tuesdays-Thursdays) Email: rzelinova@walga.asn.au

Acknowledgment: The EPT is supported by Geolce platform, developed and provided by **Fluffy Software**











Photos: R Zelinova