

### Government of Western Australia Department of Mines and Petroleum

### Western Australia's Mining Rehabilitation Fund and Abandoned Mines Program

Sarah Bellamy and Paul West Department of Mines and Petroleum

## Mining Rehabilitation Fund (MRF)

## Mining REHABILITATION Fund

## Mechanics of the MRF

- Covers 20,000 Mining Tenements
- Tenement holders must annually report disturbances on their tenement
- Rehabilitation Liability Estimate

   RLE \$50,000 threshold per tenement
- The Fund Contribution Rate 1%
- Disturbance categories
  - \$18k-\$50k/ha
  - \$2k/ha for land under rehabilitation

## The Mining Rehabilitation Fund

- Dedicated resource for abandoned mine sites
- Principal (for any site that is abandoned after 1 July 2014)
- Interest (for sites abandoned before the introduction of the MRF)
- The MRF complements a suite of compliance tools to regulate
  the industry including Mine Closure Plans
- \$90 million in the MRF + \$3 million interest (\$26 million annually)

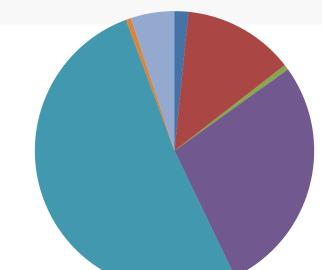


## Number of Abandoned Mines

11,411 abandoned mines in MINEDEX of which 4956 have been surveyed as part of the Inventory of Abandoned Mine Sites Progress 1999 - 2002 with <u>192,523</u> identified abandoned mine features.

A '**feature**' is one recorded item such an open pit, a shaft or a costean. Many features may be recorded at one mine site.





- Buildings/plant
- Other
- Pit
- Shaft/costean
- Shallow workings
- Tailings storage facility/heap leach
- Waste rock dump

## **Abandoned Mines Program**

Pilot sites and Ellendale

- Ellendale Diamond Mine (Shire of Derby/West Kimberley)
- Black Diamond Pit Lake
   (Shire of Collie)
- Pro-Force Plant Site (Shire of Coolgardie)
- Bulong Tailing Storage Facility (City of Kalgoorlie Boulder)
- Elverdton Tailing Storage Facility (Shire of Ravensthorpe)







## **Abandoned Mines Program**

### Pilot sites and Ellendale





#### Abandoned mines program

Projects managed under the Abandoned Mines Program

MORE



### Ellendale Diamond Mine

Unauthorised access to the Ellendale site is prohibited and trespassers will be prosecuted. The site is locked and access is monitored. MORE



### Black Diamond Pit Lake

Unstable cliffs, underwater obstacles and poor water quality represent significant safety risks.

#### MORE



### Pro-Force Plant Site

Derelict infrastructure, scrap material and unsafe surfaces represent significant safety risks.

MORE

## Case Study 1: Ellendale Diamond Mine

## Ellendale - Hydrocarbon Removal

RANSPACIFIC

Removal of approximately:

- 20,000L of waste oil
- 3,500L of oily water and
- 1,500L of coolant

NSPACIFIC

 1,000L of cooking oil
 ~\$5000 to remove (removal costs of \$0.15/L)

## Ellendale - before



## Ellendale - after



## Ellendale - Industrial Tip Clean-up (before)



# Ellendale - Industrial Tip Clean-up (after)



~\$50,000 for all civil works

## **Tailing Storage Facility Works**



Figure 1 Aerial view of Ellendale TSF 1D

- Total Area = 222ha
- Active tailings surface = 202ha 2 lifts:

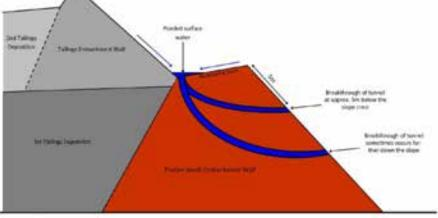
1<sup>st</sup> lift – 5-10m, Pindan Sands 2<sup>nd</sup> lift – 1-3m, Tailings



## **Tailing Storage Facility Works**



Good lessons learnt for construction of TSFs in the Kimberley

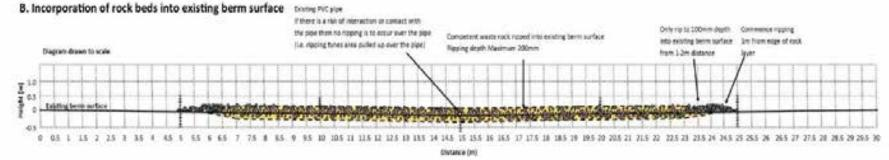


## TSF Works – Rock Beds



# Rock beds installed in problematic areas to reduce ponding

## Controlled, slow infiltration limits tunnelling



## **Tailing Storage Facility Works**



~\$60,000 for TSF civil works

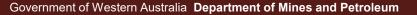
## Ellendale...and then it rained and rained




Cyclone Yvonne - 250mm in 48hrs 2 weeks after works were completed

Wettest wet season on record

Assess how TSF stood up in Q3 2017



## **Case Study 2: Black Diamond**



## **Black Diamond Consultation**

### **Black Diamond Pit Lake**


### Working Group representatives:

- Shire of Collie
- Department of Lands
- Department of Parks and Wildlife
- Collie Visitor Centre
- Black Diamond Action Group
- adjoining landowners
- DMP

### Address:

 safety risks associated with steep southern pit wall





### Improving Community Safety at the Black Diamond Pit Lake



They construe of any click factor \$1.44. Area \$57.010

### History

The Interfactual absorbored mines alle Black Charoond is incated witten the Alternate team alle Soundary in the Share of Collar, aggregemented § 5 since word of Collar in Wasterni Australia (MA)

Back Diamont is adjacent to a number of private land Job to the numb east, so well as the prover reserves to the west.

Gree public read provides access to Blank Diamond, Tergunet Read.

Back Diamond was mired for coal between the late 1940s and early 1960s by Anneganated Calibrias Pa Ltd Secon miring cases, the pit has tilled with early methy opt has.

Black Dertond hat been selected as a plot site for the Alazorkned Wires Program, using tunks from the MA lowersheet's Money Berualization Fund Mith. Mean internetion on the Roadsavel Wires Program can be found via the following Wirk http://www.brg.aw.go.tu/ Environment/Equivalent-Minary-Project-1910 Lago. A map ideal/offing the safe layerst and proyread search for Black Diamond is provided for page 4 of this factbulant.

### Community Concerns at Black Dismonth

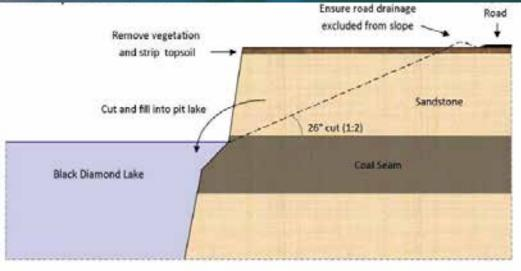
The constrainty has reased a number of safety concerns in relation to black Darkend which has Second an unitialized recreation area.

A number of anothermonical issues have also been highlighted by The community, makeding lingui itemping and poor weller quality to the pit.


Sproge warning of the dangers associated with increating on the offer has previously trans installand. A replace threa was also installand along the edge of Tergoner Rood to restrict public success to the lake. Nondets have destroyed the texts and it dates not converting present public access to the site.

Recent water levels undertaken by the Silike of Calife also included evidence of potential itergences activates in the july laws.








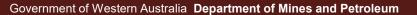






## **Black Diamond Reshaping**

Marian and Marian



## **Black Diamond Reshaping**



## **Black Diamond Next Steps**

Winter 2017 Revegetation Strategy

- Spray on growth medium to be applied at the end of the month – Dura Veg and WA Hydromulch
- Seed mix (4kg/ha) added to growth medium Griffin Coal



## **Black Diamond Next Steps**

Winter 2017 Revegetation Strategy

- Seedlings to be planted along shoreline and in western area OES and Allanson Primary School
- On ground works completed by 30 June 2017
- Working Group to focus on end land use.



### Questions

### **MRF enquiries**

Email: mrfenquiry@dmp.wa.gov.au Phone: (08) 9222 3162

### **Abandoned Mines Team**

Email: abandonedmines@dmp.wa.gov.au Phone: (08) 9222 3402

