Contaminated Land

Policy and Assessment



Phillippa Biswell

Environmental Project Officer – Earth Scientist

Sutherland Shire Council

EIANZ forum, Ballina 21 June 2017



Outline

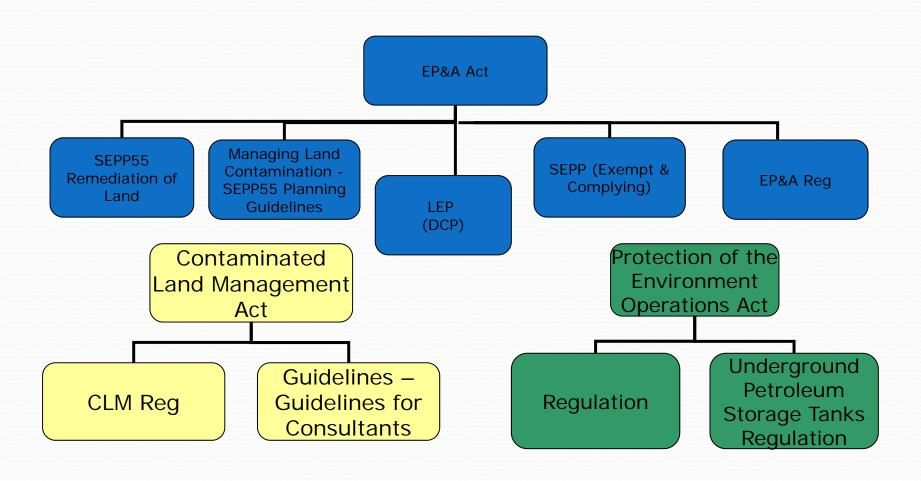
- Planning and planning tools
 - Contaminated Lands Policy / DCP
 - Contaminated Lands Information Register
 - s.149 Planning Certificates
- Assessment
 - Dealing with Contaminated Lands as part of a Development Application
- Clean up Notices
 - Dealing with Contaminated Lands under the Protection of the Environment Operations Act 1997
- Case Studies

Planning

Ensuring the documents and policies are available to enable the remediation and management of Contaminated Lands



Planning - Legislative Framework



Contaminated Land Policy

LEP – A separate contaminated clause is not included in the LEP standard instrument. Contaminated Lands and suitability of lands covered under clause 79(c) of the EP&A Act and SEPP 55.

SEPP 55 – Clause 6. The allocated zone must be suitable for the contamination status of the land when considering making an environmental planning instrument. Clause 7 – Suitable land use.

Development Control Plan – Provides the controls for certain types of development.

Protection of the Environment Operations Act – Legislation that can be used in emergency situations.

SEPP (Exempt and Complying Development Codes) 2008 – Aims to provide streamlined assessment processes for development that complies with specified development standards.

SEPP 55 – Remediation of Land

- Clause 6 Contamination and remediation to be considered in zoning or rezoning proposals.
 - Must identify classes of land
 - Will require evidence of land status prior to consenting to zone changes
- Clause 7 Contamination and remediation to be considered in determining development applications.
 - Council must consider whether the land is contaminated.
 - the land is suitable in its contaminated state or after remediation.
 - Is satisfied that remediation will be carried out prior to the land being used for the approved purpose.

 Category 1 Remediation works – Requires development consent.

- Category 2 Remediation works Requires:
 - notification to Council 1 month prior to commencement of works
 - Submission of a Validation report 30 days after completion of works to Council
- Section 9(f) allows Councils to nominate remediation works as Category 1 in a policy made under the contaminated land planning guidelines

Draft Development Control Plan 2015

- Sutherland Shire Council took the option of including additional works as Category 1 remediation in accordance with Clause 9(f) of SEPP 55.
 - Remediation work within 40m of an open drainage channel, creek or water body.
 - Remediation work involving treatment of groundwater,
 - Remediation work involving on-site treatment of contaminated soil eg: soil stabilisation, land-farming, soil washing or thermal desorption.
 - Remediation work involving on-site capping or containment of contaminated soils.

- Remediation work on a site where off-site migration of contaminants has occurred.
- Remediation work involving the removal of Petroleum and other Underground Storage Tanks.
- Reasons for nomination of Category 1 Remediation Works
 - Shallow groundwater, sensitive environments, many waterways, works often not compliant with SEPP 55.
 - SEPP 55 is difficult to enforce (Division 3 (Orders of the Court) & 4 (Offences) EP&A Act 1979)

SEPP (Exempt and Complying Development Codes) 2008

- Over rides LEP, and SEPP 55.
 - (1) If this Policy and any other State environmental planning policy, whether made before or after the commencement of this Policy, specify the same development, as either exempt development or complying development, the other Policy does not apply to that development, except as provided by subclauses (2)–(4).
- (5) Specific land exemptions for Commercial and Industrial (New Buildings and Additions) Code
 - 5(d) land that is significantly contaminated land within the meaning of the Contaminated Land Management Act 1997,
- Does not recognise that residential land can be contaminated.
- Does not apply to land that is in Class 1 & 2 ASS areas, Environmentally Sensitive land, heritage conservation area, foreshore area, affected by coastal hazard, unsewered land.

- Section 1.20 of the Act refers to covenant's imposed by Council as over-riding the SEPP.
- Conflicting legal advice as to whether a covenant can be imposed by Council or whether it must be imposed by the owner of the land to override SEPP.
- Council cannot impose a covenant on the title unless it is in accordance with a development standard s1.2. (2)(a) eg: building height, floor space ratio.
- In accepting a Development Application or Environmental Management Plan on contaminated land, consider:
 - the future likelihood of installation of swimming pools,
 - alteration of slab size,
 - excavations (to 3m) etc,
 - whether the risk assessment will still be adequate for all development permitted or whether it will need to be reassessed.
- Dept. Planning have been made aware of issue. Still waiting an outcome.

Managing Contaminated Land Guidelines

- Section 4.2 suggests that it would be useful for Councils to have a DCP that maps previous land uses associated with the activities listed in table 1 of the Guidelines. Used as a guide to areas where further information is required.
- Section 5.1 recommends a flexible information system is needed to accommodate the dynamic nature of land contamination management.

SSC's CLIR

- First began recording contaminated or potentially contaminated land in 1994.
- Limited data and stored as a hard copy
- In 2006 data was entered into a basic register on Council's database – Proclaim. Info up to 2000.
- Sought funding and approval to update and expand CLIR in 2011
- Researching and investigating properties that have had or currently has a Potentially Contaminating Activity occurring on site.
- The Potentially Contaminating Activities have been determined by Appendix A of SEPP 55 – Remediation of Land Planning Guidelines.

Processes undertaken

- Review of aerial photographs from 1930 present
- Review of historical records and archives
- Comprehensive review of Councils records
- Online internet searches
- Interviews
- Site Survey's

Service Station



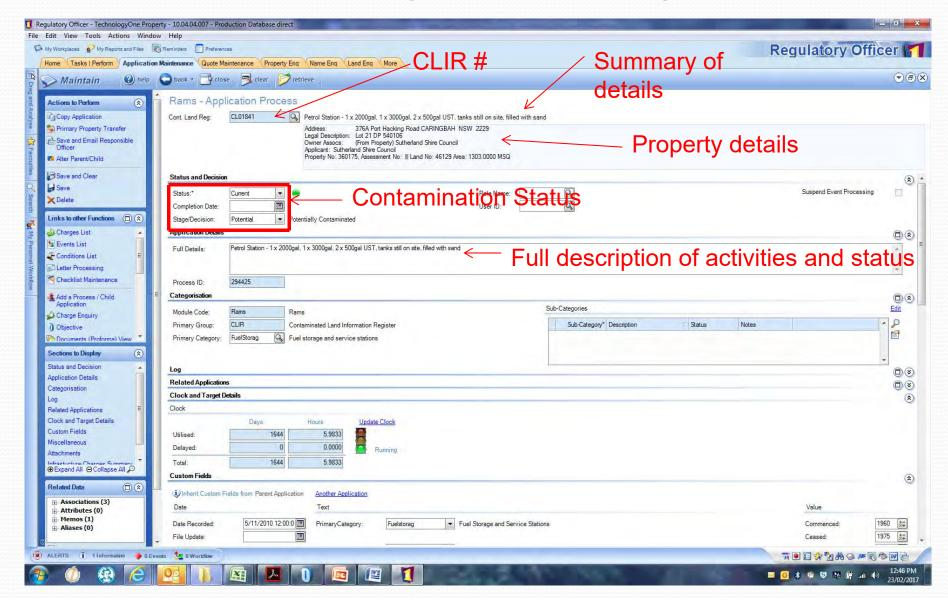
Market Gardens



Quarry

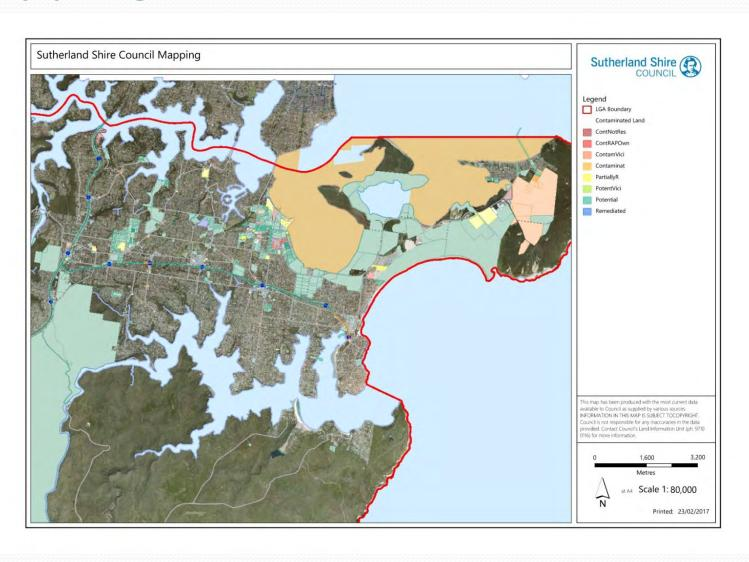


Contaminated Lands Register – Recording of information





Mapping of CLIR



GIS Mapping Tool

